

#### India Meteorological Department (Ministry of Earth Sciences)

#### BULLETIN NO.: 15 (ARB/01/2021)

TIME OF ISSUE: 0810 HOURS IST

DATED: 16.05.2021

FROM: INDIA METEOROLOGICAL DEPARTMENT (FAX NO. 24643965/24699216/24623220)

TO: CONTROL ROOM, NDM, MINISTRY OF HOME AFFAIRS (FAX.NO. 23092398/23093750) CONTROL ROOM NDMA (FAX.NO. 26701729) CABINET SECRETARIAT (FAX.NO.23012284, 23018638) PS TO HON'BLE MINISTER FOR S & T AND EARTH SCIENCES (FAX NO.23316745) SECRETARY, MOES (FAX NO. 24629777) H.Q. (INTEGRATED DEFENCE STAFF AND CDS) (FAX NO. 23005137/23005147) DIRECTOR GENERAL, DOORDARSHAN (23385843) DIRECTOR GENERAL, AIR (23421101, 23421105, 23421219) PIB MOES (FAX NO. 23389042) UNI (FAX NO. 23355841) D.G. NATIONAL DISASTER RESPONSE FORCE (NDRF) (FAX NO. 26105912, 2436 3260) DIRECTOR, PUNCTUALITY, INDIAN RAILWAYS (FAX NO. 23388503) CHIEF SECRETARY, KERALA (FAX NO. 0471-2327176) ADMINISTRATOR, LAKSHADWEEP ISLANDS (FAX NO. 0413-262184) CHIEF SECRETARY, KARNATAKA (FAX NO. 080-22258913) CHIEF SECRETARY, GOA (FAX NO. 0832-2415201) CHIEF SECRETARY, MAHARASHTRA (FAX NO. 022- 22028594) CHIEF SECRETARY, GUJARAT (FAX NO. 079-23250305) CHIEF SECRETARY, DAMAN & DIU (FAX NO. 0260-2230775) CHIEF SECRETARY, DADRA & NAGAR HAVELI (FAX NO. 0260-2645466) CHIEF SECRETARY, TAMIL (FAX NO. 044-25672304)

# Sub: Very Severe Cyclonic Storm "Tauktae" (pronounced as Tau'Te) over Eastcentral Arabian Sea: <u>Cyclone Alert for Gujarat & Diu coasts (Yellow message)</u>

The Very Severe Cyclonic Storm "Tauktae" (pronounced as Tau'Te) over eastcentral Arabian Sea moved nearly northwards with a speed of about 11 kmph during past 06 hours and lay centred at 0530 hours IST of today, the 16<sup>th</sup> May, 2021 over eastcentral Arabian Sea near latitude 15.0°N and longitude 72.7°E, about 130 km west-southwest of Panjim-Goa, 450 km south of Mumbai, 700 km south-southeast of Veraval (Gujarat) and 840 km southeast of Karachi (Pakistan).

It is very likely to intensify during next 24 hours. It is very likely to move north-northwestwards and reach Gujarat coast in the evening hours of 17<sup>th</sup> & cross Gujarat coast between Porbandar & Mahuva (Bhavnagar district) around 18<sup>th</sup> May early morning. Forecast track and intensity are given in the following table:

Date/Time(IST)	Position (Lat. ⁰N/ long. ⁰E)	Maximum sustained surface wind speed (Kmph)	Category of cyclonic disturbance
16.05.21/0530	15.0/72.7	120-130 gusting to 145	Very Severe Cyclonic Storm
16.05.21/1130	15.8/72.4	130-140 gusting to 155	Very Severe Cyclonic Storm
16.05.21/1730	16.5/72.0	140-150 gusting to 165	Very Severe Cyclonic Storm
16.05.21/2330	17.3/71.5	145-155 gusting to 170	Very Severe Cyclonic Storm
17.05.21/0530	18.1/71.2	150-160 gusting to 175	Very Severe Cyclonic Storm
17.05.21/1730	19.5/70.7	150-160 gusting to 175	Very Severe Cyclonic Storm
18.05.21/0530	21.0/70.6	150-160 gusting to 175	Very Severe Cyclonic Storm
18.05.21/1730	22.6/71.0	70-80 gusting to 90	Cyclonic Storm
19.05.21/0530	24.2/71.7	30-40 gusting to 50	Depression

#### Warnings:

- (i) Rainfall:
  - **Kerala:** Light to moderate rainfall at many places with heavy to very heavy falls at isolated places on 16<sup>th</sup> and heavy falls at isolated places on 17<sup>th</sup> May.
  - Karnataka (coastal & adjoining Ghat districts): Light to moderate rainfall at most places with heavy to very heavy falls at isolated places on 16<sup>th</sup>.
  - Konkan & Goa: Light to moderate rainfall at most places with heavy to very heavy falls at a few places over Konkan & Goa & adjoining Ghat areas on 16<sup>th</sup> and heavy falls at isolated places on 17<sup>th</sup> May over north Konkan.
  - **Gujarat:** Light to moderate rainfall at many places very likely to commence over coastal districts of Saurashtra from 16<sup>th</sup> May afternoon, with heavy to very heavy falls at isolated places over Saurashtra & Kutch and Diu and extremely heavy falls at isolated places on 17<sup>th</sup> and with heavy to very heavy falls at a few places over Saurashtra & Kutch and Diu with extremely heavy falls (≥ 20 cm) at isolated places on 18<sup>th</sup>.
  - **Rajasthan:** Light to moderate rainfall at many places with heavy to very heavy falls at isolated places very likely over south Rajasthan on 18<sup>th</sup> & over Rajasthan on 19<sup>th</sup> May.

## (ii) Wind warning

- Gale wind speed reaching 120–130 kmph gusting to 145 kmph is prevailing over eastcentral Arabian Sea. It is likely to increase over eastcentral Arabian Sea becoming 145-155 kmph gusting to 170 kmph from 16<sup>th</sup> May morning.
- Gale winds speed reaching 70-80 kmph gusting to 90 kmph along & off south Maharashtra –Goa and adjoining Karnataka coasts on 16<sup>th</sup>, 40-50 kmph gusting to 60 kmph along & off north Maharashtra coast on 16<sup>th</sup>. It is likely to become 65- 75 kmph gusting to 85 kmph along & off north Maharashtra coast from 17<sup>th</sup> till 18<sup>th</sup> morning.
- Squally wind speed reaching 40-50 kmph gusting to 60 kmph likely over northeast Arabian Sea and along & off south Gujarat & Daman and Diu coasts from 16th morning and gradually increase becoming Gale winds speed reaching 150-160 kmph gusting to 175 kmph over northeast Arabian Sea and along & off Gujarat coast (Porbandar, Junagarh, Gir Somnath, Amreli) and 120 -150 kmph gusting to 165 kmph over Devbhoomi Dwarka, Jamnagar, Bhavnagar districts of Gujarat from early hours of 18th. Gale winds speed reaching 70-80 kmph gusting to 90 kmph likely to prevail along & off Dadra, Nagar Haveli, Daman, Valsad, Navsari, Surat, Bharuch, southern parts of Ahmedabad, Anand districts from 17<sup>th</sup> mid-night till 18<sup>th</sup> morning.

#### (iii) Sea condition

- Sea condition over eastcentral Arabian Sea will be very high to Phenomenal on 16<sup>th</sup> May and over northeast Arabian Sea on 17<sup>th</sup> & 18<sup>th</sup> May.
- Sea conditions will be very rough to High along & off Maharashtra–Goa coasts on 16<sup>th</sup> May and along & off north Maharashtra coast on 17<sup>th</sup> Morning. It is very likely to be very rough to High along & off south Gujarat coast from 17<sup>th</sup> May morning and very high to Phenomenal from 17<sup>th</sup> midnight.

#### (iv) Storm surge warning

Tidal wave of about 3 m Junagarh,1-2.5 m above astronomical tide is likely to inundate coastal areas of Diu, Gir Somnath, Amreli, Bharuch, Bhavnagar, Ahmedabad, Anand, Surat and about 0.5 -1m over Devbhoomi Dwarka , Jamnagar, Porbandar, Kutch the remaining coastal districts of Gujarat during the time of landfall.(Details enclosed).

### (v) Fishermen Warning

- Total suspension of fishing operations over eastcentral Arabian Sea and along & off Karnataka-Goa–Maharashtra coasts.
- Total suspension of fishing operations over northeast Arabian Sea and along & off Gujarat coast from 17<sup>th</sup> May.
- The fishermen are advised not to venture into eastcentral Arabian Sea along & off Karnataka coast till 17<sup>th</sup> Morning and into eastcentral Arabian Sea and along & off Maharashtra–Goa coasts and into northeast Arabian Sea along & off Gujarat coast till 18<sup>th</sup> May.
- Those who are out at Sea over north Arabian Sea are advised to return to the coast.

# (vi) (A) Damage Expected over Kutch, Porbandar, Junagarh, Gir Somnath, Amreli, Jamnagar & Bhavnagar districts of Gujarat:

- Total destruction of thatched houses/ extensive damage to kutcha houses. Some damage to pucca houses. Potential threat from flying objects.
- Bending/ uprooting of power and communication poles.
- Major damage to Kutcha and Pucca roads. Flooding of escape routes. Minor disruption of railways, overhead power lines and signaling systems.
- > Widespread damage to salt pans & standing crops,. Blowing down of bushy trees.
- > Small boats, country crafts may get detached from moorings.
- Visibility severely affected.

### (vi) (B) Damage Expected over Devbhoomi Dwarka, Rajkot, Botad & Morbi districts of Gujarat:

- Major damage to thatched houses/ huts. Roof tops may blow off. Unattached metal sheets may fly.
- Minor damage to power and communication lines.
- > Major damage to Kutcha and some damage to Pucca roads. Flooding of escape routes.
- Breaking of tree branches, uprooting of large avenue trees. Moderate damage to banana and papaya trees. Large dead limbs blown from trees.
- Major damage to coastal crops.
- > Damage to embankments/ salt pans.

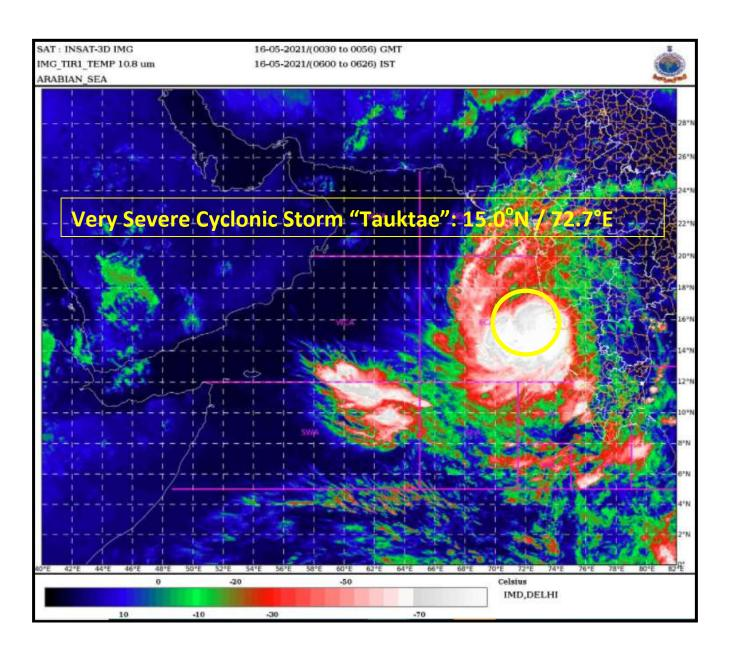
#### (vii) Action Suggested:

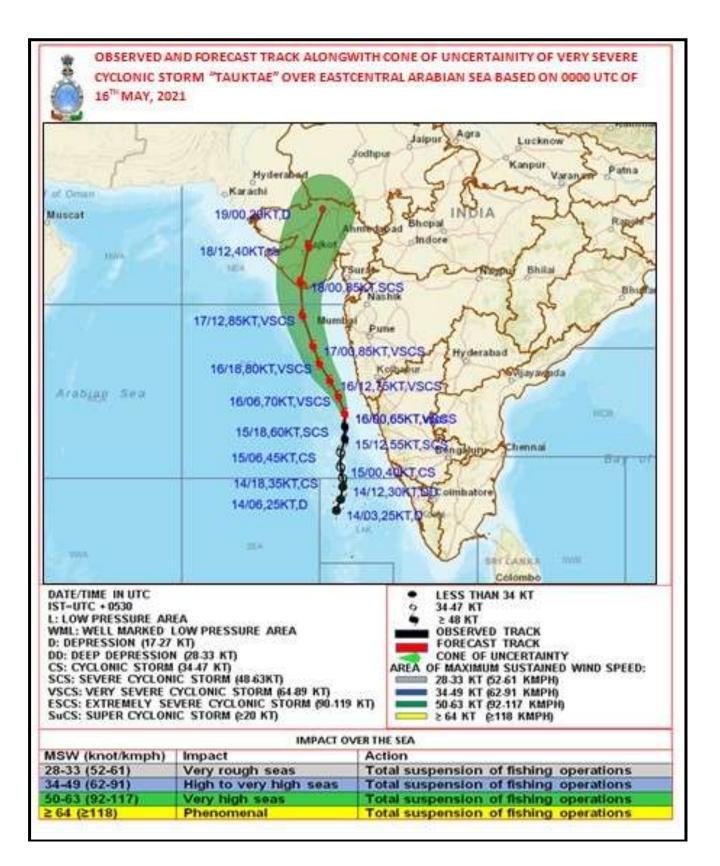
- > Total suspension of fishing operations.
- > Judicious regulation of rail and road traffic.
- > People in affected areas to remain indoors.
- > Movement in motor boats and small ships unsafe.

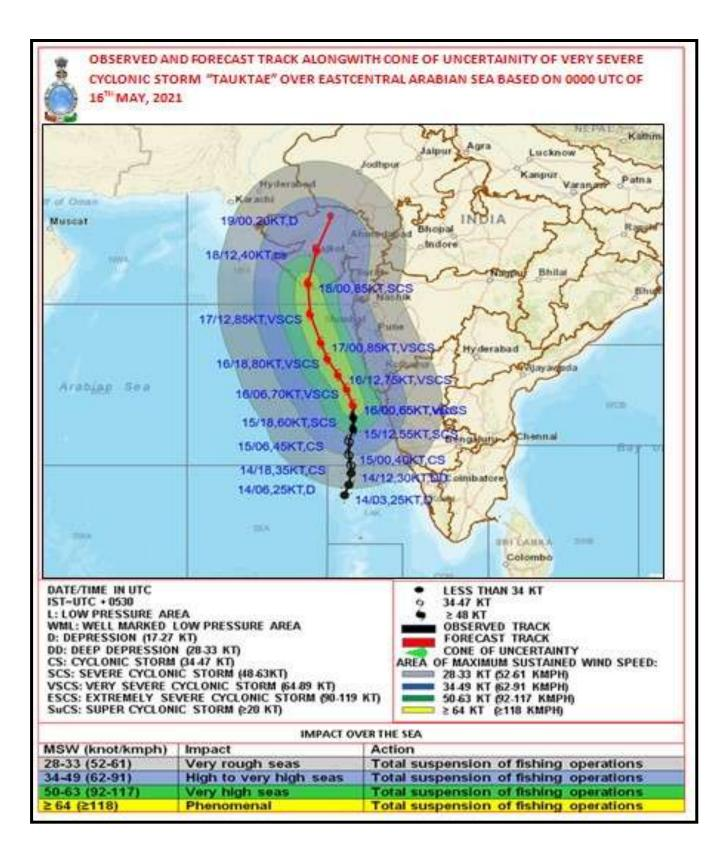
The next bulletin will be issued at 1130 hrs IST of today, the 16th May, 2021.

(Sunitha Devi S) Scientist-F, RSMC, New Delhi

Copy to: ACWC Chennai/ ACWC Mumbai/ MC Goa/ MC Bengaluru/ CWC Ahmedabad/ Thiruvanathapuram.







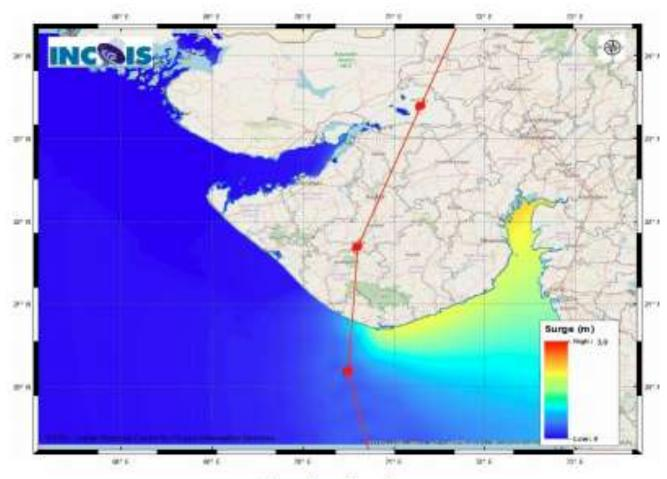


Figure:Storm Surge Map

# STORM SURGE HEIGHT INFORMATION:

\* The below listed surge heights are over and above astronomical tide.

MANDAL/TALUK	DISTRICT	STATE / UNION TERRITORY	NEAREST PLACE OF HABITATION	STORM SURGE (m) *	EXPECTED INUNDATION EXTENT (km)
Una	Junagadh	Gujarat	Um	1.4-3.0	Upto 0.9
Kodinar	Gir Sonmath	Gujarat	Kodinar	1.3-2,4	Upto 0.4
Kodinar	Gir Sonmath	Gujarat	Kodinar	1.3-2.4	Upto 0.4
Khambhat	Anand	Gujarat	Akhol	0.8-2.3	Upto 1.2
Khambhat	Anand	Gujarat	Akhol	0.8-2.3	Upto 1.2
Dhandhuka	Ahmadahad	Gujarat	Mitti	0.6-2.3	Upto 2.1
Diu	Diu	Daman and Diu	Dia	1.1-2.3	Lipto 0.7
Rajula	Amreli	Gujarat	Patva	0.6-2.2	Upto 0.3
Jambusar	Bharuch	Gujarat	Devla	1.1-2.2	Upto 2.2
Jafarabad	Amreli	Gujarat	Rohisa	2.0-2.1	Upto 0.1
Mahuva	Bhavnagar	Gujarat	Mahuva	1.7-2.0	Upto 0.1
Mahuva	Bhavmagar	Gujarat	Mahuva	1.7-2.0	Upto 0.1
Alibag	Rzigarh	Maharashtra	Ranjankhar Duvali	0.3-0.7	Upto 1.9
Bharuch	Bharuch	Gujarat	Manad	1.6-1.8	Upto 0.1
Bhavnagar	Bhavnagar	Gujarat	Narbad	1,2-2,2	Upto 2.4
Bombay	Mumbai City	Maharashtra	Greater Bombay	0.6-0.8	Nil
Borsad	Anand	Gujarat	Tithor	1.6-1.6	Upto 0.3
Chorasi	Surat	Gujarat	Bhimpor	1.2-1.5	Upto 0.5
Dahanu	Palghar	Maharashtra	Narpad	0.2-1.0	Upto 1.0
Daman	Daman	Daman and Diu	Daman	0.8-1.1	Nil
Gandevi	Navsari	Gujarat	Mendhar	1.1-1.3	Upto 1.2
Greater Bombay	Mumbai Suburban	Maharashtra	Greater Bombuy	0.7-0.8	Upto 1.6
Harisot Mahal	Bharuch	Gujarat	Kantiyajal	1.0-1.8	Upto 0.9
Haziea	Surat	Gujarat	Hajira Ina (ina)	0.9-1.7	Upto 1.0
Jaminagar	Janmagar	Gujarat	Jammagar	0.3-0.3	Nil
Jodiya	Janunagar	Gujarat	Navlakhi	0.2-0,4	Upto 0.1
Maliya	Junagadh	Gujarat	Vadodra Dodiya	0.4-0.4	Upto 0.1
Mangaon	Raigarh	Maharashtra	Water Body	0.5-0.5	Upto 0.1
Mangrol	Junagadh	Gujarat	Khambhaliya	0.2-0.3	Upto 0.1
Morbi	Kachchh	Gujarat	Navlakhi	0.2-0.4	Upto 1.0
Mundra	Bhavnagar	Gujarat	Vadgam	1.7-1.7	Upto 0.6
Murud	Raigarh	Maharashtra	Water Body	0.5-0.6	Upto 0.2
Navsari	Navsari	Gujarat	Borsi	0.7-1.5	Upto 0.4